#### AGENDA REGULAR DRAINAGE MEETING OCTOBER 24, 2018

- 1. Open Meeting
- 2. Approve Agenda
- 3. Approve Minutes October 17, 2018 Regular Drainage Meeting

Documents:

#### 10\_17\_2018 - DRAINAGE MINUTES.PDF

4. Approve Claims For Payment Pay Date of Friday, October 26, 2018

Documents:

#### PAYABLES-DRAINAGE PUBLICATION.PDF

5. Discuss, With Possible Action, Repair Summary For Utility Permit #2018-4

Documents:

2018-4 HEART OF IOWA UTILITY PERMIT REPAIR SUMMARY.PDF

6. Approve Utility Permit #2018-11 With Century Link

Documents:

2018-11 CENTURYLINK UTILITY PERMIT PLANS.PDF 2018-11 CENTURYLINK UTILITY PERMIT.PDF

7. Approve Utility Permit #2018-12 With South Front Networks

Documents:

2018-12 SOUTH FRONT NETWORKS UTILITY PERMIT.PDF 2018-12 SOUTH FRONT NETWORKS UTILITY PERMIT PLANS.PDF

- 8. Other Business
- 9. Adjourn Meeting

### **REGULAR DRAINAGE MEETING**

#### 10/17/2018 - Minutes

1. Open Meeting

Hardin County Board of Supervisors Chairman, BJ Hoffman, opened the meeting. Also present were Supervisors, Lance Granzow and Renee McClellan; Ed Drake and Dave Nelson with Radcliffe Telephone Company; Dan Olsen and Randy Wikert with Finley Engineering; Lee Gallentine and James Sweeney with Clapsaddle-Garber Associates (CGA); Drainage Clerk, Tina Schlemme.

- Approve Agenda McClellan moved, Granzow seconded to approve the agenda as presented. All ayes. Motion carried.
- 3. Approve Minutes

Granzow moved, McClellan seconded to approve the minutes of the October 10, 2018 regular drainage meeting. All ayes. Motion carried.

4. Discuss, With Possible Action, Utility Permits With Radcliffe Telephone Co

Much discussion was had regarding the outstanding utility permit with Radcliffe Telephone Company. Drake explained that a portion of the project plans submitted were a part of a previously submitted utility permit with secondary roads before the drainage utility permit application process began. It was clarified that the solid lines on the plans were already installed and the dashed lines were proposed installation for this permit. It was stated that the fiber optic line would be installed at 30"-32" and it appears the tile (from intakes) is approximately 8 feet deep. Radcliffe Telephone would more than likely be asking for a variance to bury their cable above the tile. Drake, Olsen, Wikert and Nelson agreed to work with CGA on compliance moving forward. Schlemme is to send all GPS points from previous Buckeye drainage projects to Drake to assist in locating the tile. Drake agreed he would try to submit suggestions to modify the existing permit for better clarification. Granzow moved, McClellan seconded to suspend the cease and desist order for Radcliffe Telephone Company for them to work with CGA on installation. All ayes. Motion carried.

- 5. DD 52 Approve Legal Petition To Be Filed With Piel Manufacturing No action was taken as the petition has not been received yet from the attorney for approval.
- 6. DD 25 Discuss, With Possible Action, Updates On Project

Gallentine stated he has not received all the necessary documentation as requested from Farm Tile Pro. No action necessary.

Schlemme added that Drainage Attorney, Mike Richards, had updated that the railroad is working with him and they should have an agreement to proceed with the project by next week.

#### 7. DD 25 Lat 3 - Approve Work Order Request #226

Granzow moved, Hoffman seconded to approve Work Order Request #226 for a blowout reported in the SW1/4 of 22-86-22 near the last repair in the apple orchard. CGA is to investigate and report back. All ayes. Motion carried.

- DD 55-3 Laterals 9, 9A And 9C Acknowledge Receipt Of Completion Report And Set Completion Hearing Date McClellan moved, Granzow seconded to acknowledge receipt of the Completion Report on Repairs to Laterals 9, 9A and 9C dated October 15, 2018 and to set the hearing date as Wednesday, December 12, 2018 at 1:00 P.M. in the lower level conference room. All ayes. Motion carried.
- 9. Other Business

DD H-H 3-110 - Schlemme stated the Randy Silvest had stopped in and was upset with a letter he received from Hamilton County. He would like drainage facilities installed to his property line rather than needing to install 1/2 mile of tile through a neighbor's land to obtain an outlet. This tile would be located in Hamilton County. The Trustees agreed for Schlemme to send a letter to Silvest stating the procedures on how to petition for an improvement and cc: Hamilton County on it.

#### 10. Adjourn Meeting

Granzow moved, McClellan seconded to adjourn the meeting. All ayes. Motion carried.



# Hardin County

Drainage Claims with Pay Date of 10/26/2018

Description	Vendor	Amount
DD 55-3 LAT 9C PAY ESTIMATE 5	Hands On Excavating LLC.	399.28
DD 124 ENG SVCS 8/27-9/20	Clapsaddle-Garber Assoc	721.35
DD 167 ENG SVCS 9/14-10/12	Clapsaddle-Garber Assoc	964.00
DD 25 LEGAL SERVICES	The Davis Brown Law Firm	560.00
DD 25 ENG SVCS 9/14-10/12	Clapsaddle-Garber Assoc	2,284.70
DD 55-3 LAT 12 LEGAL	The Davis Brown Law Firm	752.50
DD 95 WO 162 CLAIM FOR DMGS 2018 SOYBEANS	Cleveland, James O	1,304.04
DD 55-3 LAT 9 PAY EST 5	Hands On Excavating LLC.	538.60



# **Drainage Utility Permit Application** Hardin County


52-14

		9-210
Applicant:	Jay Duncan	TIMAWILL
Contact Email:	jduncan@heartofiowa.coop	e-mail us
Contact Phone:	(641) 486-2211	Tirawill e-wail us maps.
Utility Type:	Communications	
Drainage District:	Drainage Districts \DD 48	
Description of Work:	Install fiber optic to house number 20024.	
	Heart of Iowa 502 Main St PO Box 130 Union, IA	

Pursuant to Code of Iowa Section 468.186, approval is hereby requested for the right, privilege and authority to construct, operate and maintain utilities on, over, across or beaneath established Hardin County Drainage Districts, subject to the attached Requirements for Construction On, Over, Across or Beneath Established Drainage Districts. Failure to comply with said requirements shall be ground for revocation of the permit by the Hardin County Board of Supervisors.

Applicant Signature		Date
Submit Form and Location Plan To:	Hardin County Auditor's Attn: Drainage Clerk 1215 Edgington Ave, Suil	LED
	Eldora, IA 50627 Phone (641) 939-8111 Fax (641) 939-8245 drainage@hardincountyi	COUNTY AUD
For Office Use Only Application Approval:		
By: Board of Supervisor Chairman, Acting as Drai	nnne Nistrict Trustae	Date:
	-	2018-4

# Beacon<sup>™</sup> Hardin County, IA



### **Drainage District:**

#48

#### **Investigation Summary:**

- Utility company (Heart of Iowa Communications Cooperative) requested to pass fiberoptic cable under the Main Open Ditch of Drainage District #48. Said crossing took place on the east side of M Avenue, located in the NW¼ Section 25, Township 88 North, Range 21 West.
- The contractor completing said work located the path and depth of the cable boring in the vicinity of the Main Open Ditch, with depths ranging from 6.5 feet to 16 feet.
- Shot existing flowline of Main Open Ditch. When compared to the utility locates, utility is 11-½ feet +/- below the existing flowline.
- The depth of silt in said Main Open Ditch was not determined from historical records. However, should a cleanout occur, the 11-½ feet depth indicates that the cable should be well below the original design flowline.

### Contractor Time and Materials (spent while CGA was on-site):

None recorded. All work was completed by contractor under Heart of Iowa Communications Cooperative's employ and CGA was not on-site while work was being completed.

### Additional Actions Recommended:

No signage was installed by utility company since utility was installed in road ditch and under road surface. Either they need signage installed or said requirement waived by the District Trustees



CONSTRUCTION ENGINEERING DATE: 10/12/2018 1 **OBSERVATION REPORT** DAYS OF WEEK: SMTWTRS PERMIT PROJECT NUMBER: 6486.Z # 2018-SHEET NO. CH @ BRIDE OF EA. COUNTY, ROUTE, ROAD: NSRT OF. NORSTOF LOWER 30'S TO MID 40'S 784 LOCATION: DD 48 HEM CLOUDY, LIGHT WIND DESCRIPTION OF WORK AND MATERIAL USED FOR EACH OPERATION, INCLUDING CONTRACTOR/SUB NAME, ITEM NO. AND LOCATION 11:15 A.M. LEPT ACKEEY AFTER LONDING EQUIPMENT, DOWN LOADING JOB FILE TO DATA COLLECTOR AND GETTING JOB INFORMATION 11:45 AIM ARRIVED ON JOBSITE & SET GRS BASE ON HARDIN COUNTY GPS MONUMENT # 8043 ON EAST SIDE OFN AVE 0,5' NORTH OF 195 Fh 57 3/4" OX 2.0' FROM REROD U.Z' + DEEP LIN SW CORNER 15T 1; SO P.M. SET DRIVE ON WEST SIDE OF MAVE NORTH OF RIWMA BUILDING OR 3324,5 \$ NORTH OF CO HWY D-41, 215 \$ NORTH & 1.8 \$ EAST OF END WFP 2100 PM, MOVED GPS BASE FROM HC GPS MON TO GPS # 300. ZIZOPIM, EPS BASE WAS SET UP ON GPS#300 3/4 "O FRON PER OD 2:25 P.M. CHECK BACK INTO HC GPS MONUMENT # 8043 WITH GOTH HORIZONTHE AND VERTICAL CHECKING GOOD. 2:30 P.M. CHECKED GPS # 4 ZUT X IN SW CORNER BRIDGE ABUTMENT WITH GOOD HORIZONTAL POSITION WITH VERTICHL POSITION SHOWING CO.07 Z:3SP.M. OFTIC LINE FOR HEART OF JOWA @ DD # 48 SHAT SEE SKETCH FOR DETAILS ON SHEET 3 OPEN DITCH CROSSING. 3, ZYP, M. PICTURE # 1366 SEE PICTURE FORDETHIS 3126P.M. PICTURE # 1868 SEE PICTURE FOR DETAILS 3:27 P.M. PLUMRE # 1869 & # 1870 SEEPICTURE FOR DEVELLS. 3128 P.M. MOTURE # 1871 SEEPICTURE FOR DETHILS 3:29 P.M. PICITURET 1872 8 #1874 SEE PUTURE FOR DETAILS, 3:30P.M. PICTURE # 1873 SEE PICTURE FOR DETAILS. 3:37 P.M. PICTURE # 1877 SEE PICTURE FOR DETAILS. 3,4.5 P.M TORE DOWN GPS BASE AND LEFT SITE, I Certify that the work described in this report was incorporated into this contract unless otherwise noted. Observer's Signature: Date Prepared: Degs Penning 10/12/2018 Reviewed by: Engineer Date Reviewed


Users\Ryken Standard Forms and Procedures\Company Forms\Construction Engineering Observation Report (1)

LOWER 30'S TO MID 40'S CLOUDY, LIGHT WWD JOB # 6486.2. PERMIT Clapsaddle-Garber Associates, Inc. #2018 -4 16 East Main Street, Marshalltown, Iowa 50158, ph 641-752-6701 PN D.P. 10/12/2018 1523 South Bell Avenue, Suite 101, Ames, Iowa 50010, ph 515-232-1784 5106 Nordic Drive, Cedar Falls, Iowa 50613, ph 319-266-0258 Computed By\_\_\_ Date. 739 Park Avenue, Ackley, Iowa 50601, ph 641-847-3273 Checked By\_ Date. 511 Bank Street, Webster City, Iowa 50595, ph 515-832-1876 103 East State Street, Suite 430, Mason City, Iowa 50402, ph 641-423-1451 Subject\_ 800-542-7981, www.cgaconsultants.com HEART OF TOWA FIRER OFTIC CABLE CROSS OPEN DITCH # DO 43 GPS # 340 1095:60 TOP CONCRETE BRIDGE DECK -12,42 TOPDECK TO FLOD 1083,18 FLDD 317 E76 ES10E 6PS# 311 1087,707 65 ABOVE FOR SSIDE DD - 16.0' GROUND TO FOL - 318 65 LOCATE FOL 1071.707' FOL ELEUATION - 319 65 LOCATE FOL 6 チレ 320 65 LOCATE FOL - 321 65 LOCATE FOL S. O'DEEP 336 65 WATER 1087,690 65 ABOUS FOLNSIDE 6PS# 334 - 323 65 LOCATE FOL EDGE 00 - 16.0' GROUND TO FOL 323 65 LOCATE FOL 2 324 65 LOCATE FOL GIS'DEEP 1071,69 FOL ELEVATION 325 65 LOCATE FOL 326 65 LO CATE FOL 327 65 LOCATE FOL 8.0 DEEP 11,47 FROM FLOD 335 CS 329 GS LOCATE FOL 51'NS X 28'E-W WATER 328 GS LOCATE FOL 11.0'DEEP TO FIBER OPTIC LINE EDGe CON CRETE BRIDGE 330 GS LOCATE FOL -332 ES LOCATE FOL 16.0'DEEP -333 ES LOCATE FOL 16.0'DEEP 334 65 LOCATE FOL 16.0'DEEP 316 DECK ECOLDE GPS# 3 TO TOP CONCRET BRIDGEDECK OPEW O.4 WOFEEDBE DITCH (12.42' TOP DECK OPEN DITCH 3 BOOCHATCH TOFLOD 312 GOOD WATER 311 25 LOCATE FOL 16.0 DEEP 310 55 LOCATE FOL GPS# 337 CBH 4 D 310 309 65 LOCATE FOL E06 -315 E BRIDGE - EROMO - 308 65 LOCHTE FOL 16,5'DEEP ESIDE 307 65 LOCATE FOL 306 65 LOCATE FOL 17' DEEP FOUND LUTXIN 305 65 LOLATE FOL SW CONGRETE BOY GS LOCATE FOL 15' BEEP 303 65 LOCATE FOL BRIDGE ABUTMENT 302 65 LOCATE FOL 314 ECGESIDE

5

Sheet No. 3 of 3

FIRT# 1866 IS LOOKING NORTH ON MAVENUE TOWARDS BRIDGE OVER DD#43 OPENDITCH SHOWING LOCATES OF HEART OF JOINT FIBER OPTIC CROSSING DD IN EAST DITCH





LOOKING BOWN OW EAST EDGE BRIDGE DECK PILTURE # 1868 SHOWING GAS# 340 TOP OF CONCRETE BRIDGE DECK 014 WEST OF EAST EDGE OF BRIDGE DECK TO ME ASURE DOWN TOFL OF DRAINASS DITCH

N

PILTURE # 1869 IS LOOKING NORTH IN EAST DITCH SHOWING LOCATION OF HEART OF JOWA FIBER OFTIC CROSSING



TW



PICTURE # 1870 IS LOOKING NW TO WARDS BRIDGE SHOWING HEART OF JOWA FIBER OFTIC CABLE CROSSING DO #48 OPEN DITCH PICTURE #1871 IS LOOKING NORTH SHOWING LOCHTION OF HEARD OF FOWA FIBER OPTIC CABLE LOCATES FROM NORTH IN EAST DITCH OF MANENCIE UP TO OPEN DUTCH CROSSING,





N

N

PILTURE# 1872 IS LOOKING SOUTH SHOWING MEARTOF JOWA LOCATES FOR FIBER OFTIC CABLE GOING INTO EAST DITCHOF MAVENUE TO CROSS DO#48 OPEN DITCH PTETURE #1874 IS LOOKING SW TOWARDS BRIDGE SHOWING HEART OF JOWA FUBER OPTIC CABLE CROSSING DD#48 OPEN DITCH.



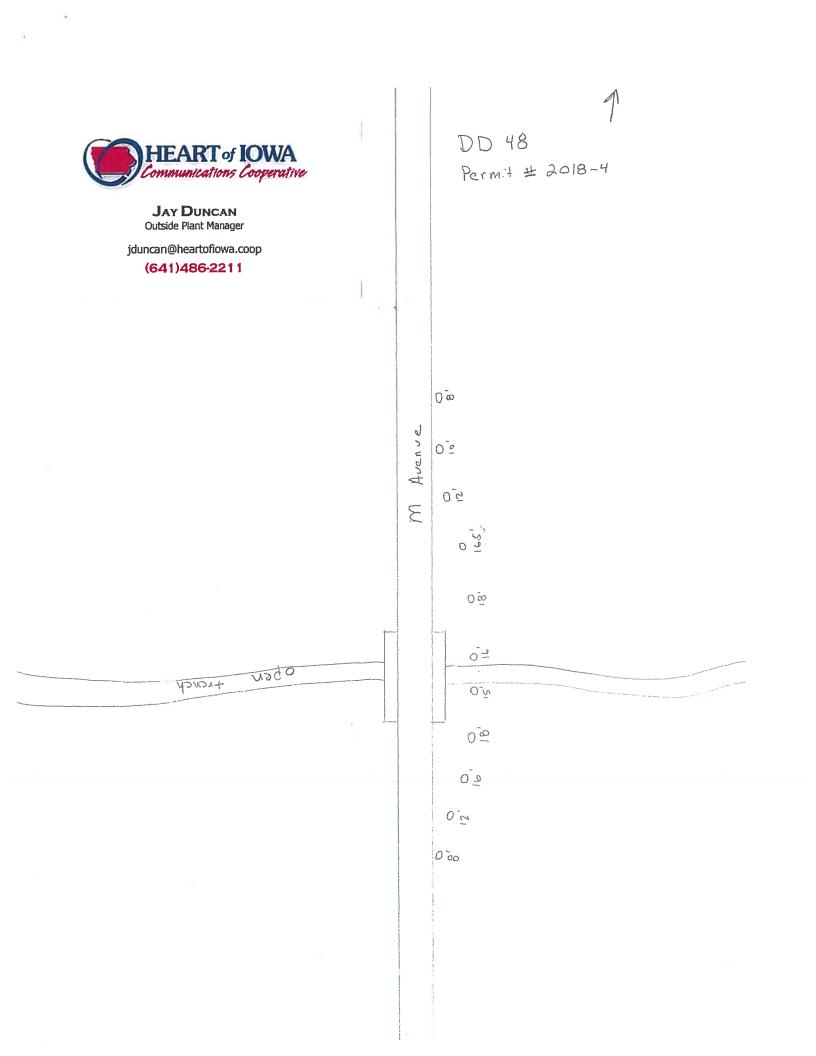
N



PICTURE #1875 IS LOOKING SOUTH IN EAST DITCH OF MAVENUE SHOWING HEARTOF JOWA FIBER OPTIC CABLE LOCATES FROM SOUTH UP TO DD#48 OPEN DITCH PICTURE # 1877 IS LOOKING SOUTH SHOWING HEART OF JOWA FIBER OPTIC TILE LOCATES IN EAST DITCH OF MANENUE THROUGH DD#48 CPEN DITCH



N



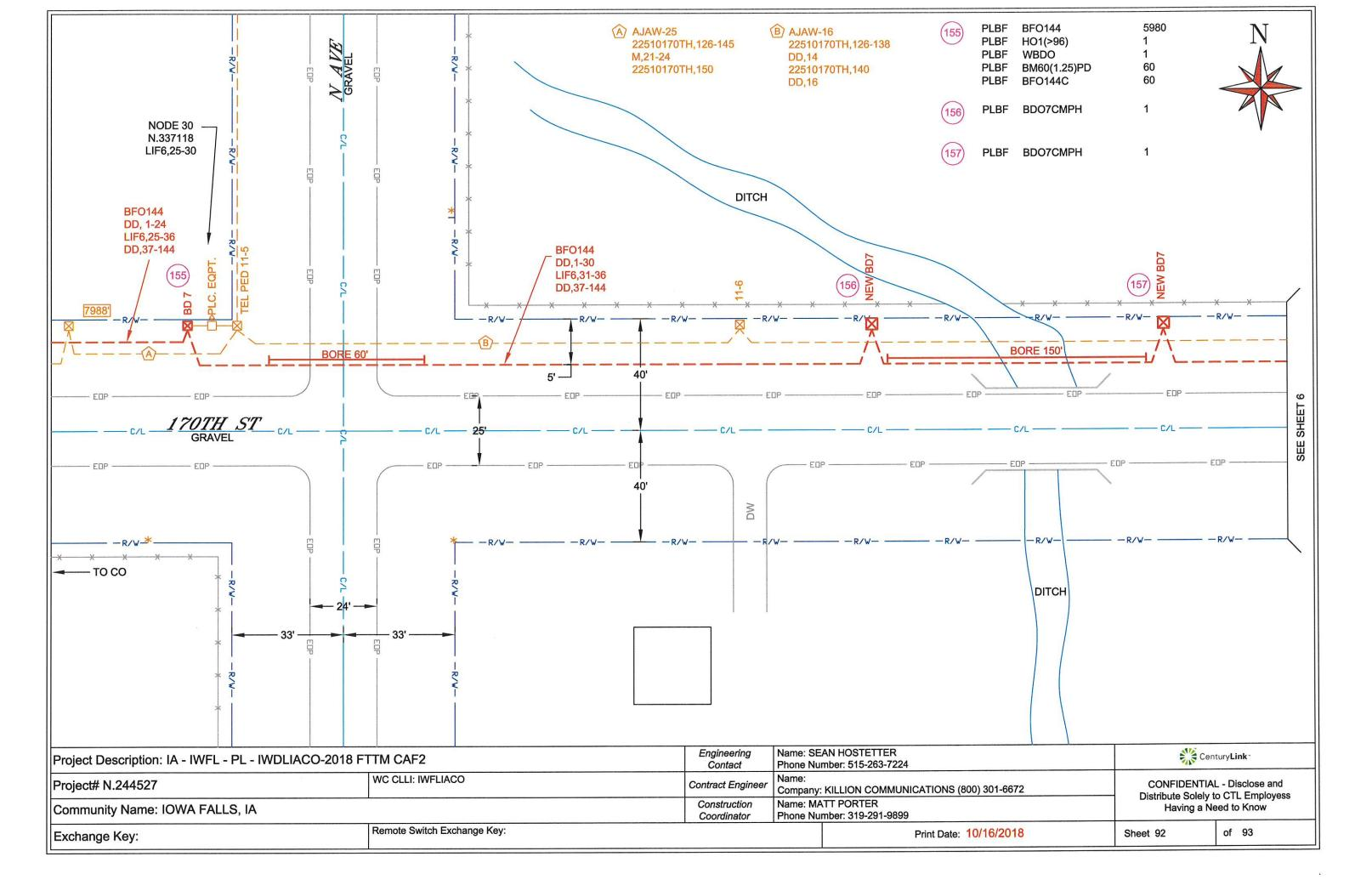
JOB# 6486.Z

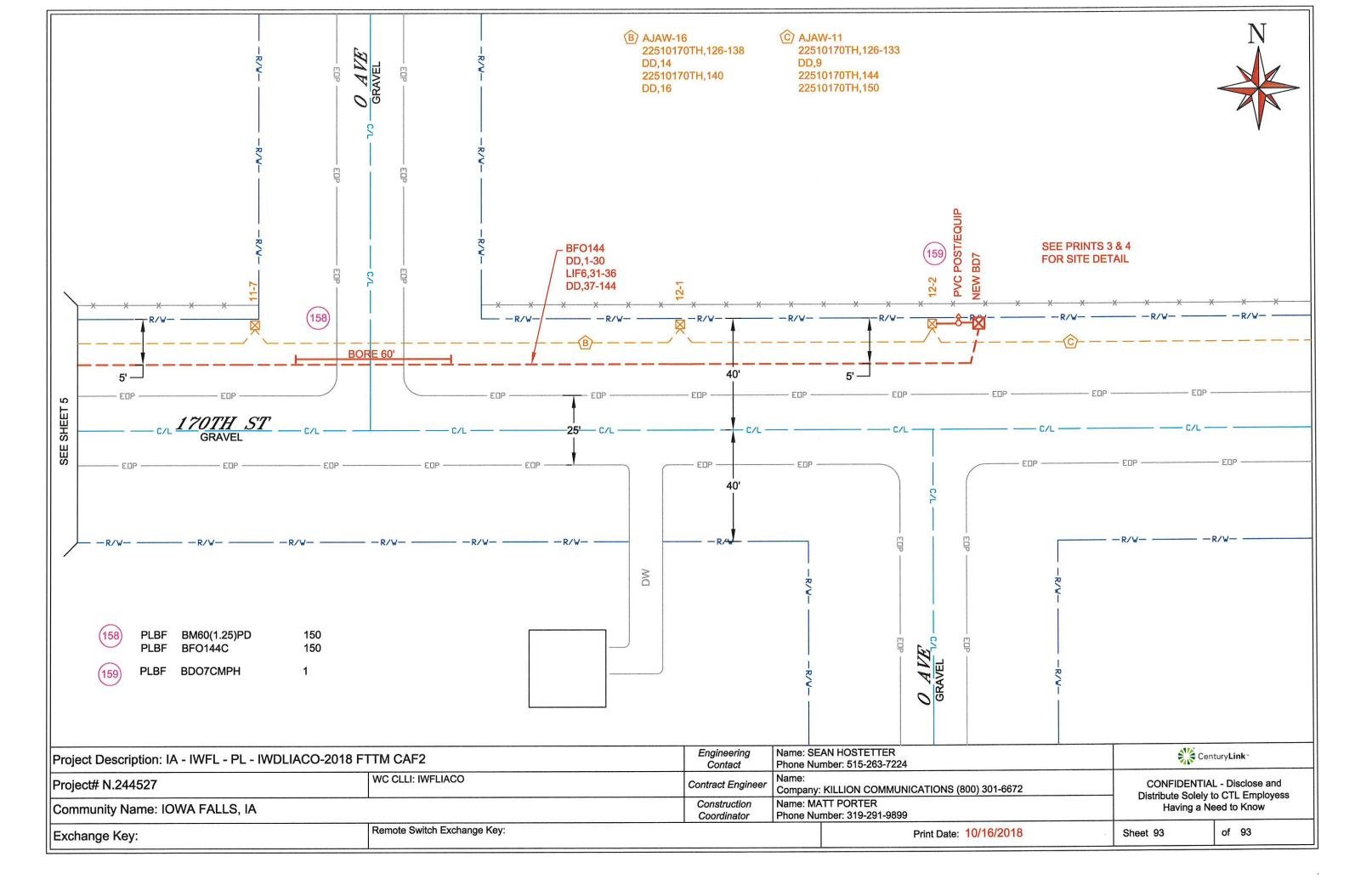
6486 DD48 10-12-2018 DP

. .

HEART OF IOWA FIBER OFTIC CABLE CROSS OPEN DITCH DD#48 (PERMIT # 2018-4)

4,3612153.256,4988347.454,1095.431,CUT X FND SWABUT 14,3612172.714,4988332.672,1082.729,FL 300,3611328.734,4988331.460,1128.168,CPT 34 IR 301,3611326.222,4988329.655,1128.479,END WFP FROM S 302,3612103.400,4988373.873,1094.081,FOL HOI LOCATE MARK 303,3612109.309,4988375.488,1094.350,FOL HOI LOCATE MARK 304,3612112.911,4988376.611,1093.700,FOL HOI LOCATE MARK 15' DEEP 305,3612118.769,4988377.128,1093.546,FOL HOI LOCATE MARK 306,3612128.237,4988380.542,1092.004,FOL HOI LOCATE MARK 307,3612133.520,4988383.257,1090.699,FOL HOI LOCATE MARK 308,3612144.581,4988385.128,1089.691,FOL HOI LOCATE MARK 308,3612144.581,4988385.128,1089.691,FOL HOI LOCATE MARK 308,3612144.581,4988385.128,1089.691,FOL HOI LOCATE MARK 309,3612151.264,4988386.547,1089.514,FOL HOI LOCATE MARK 310,3612157.231,4988387.963,1089.098,FOL HOI LOCATE MARK 311,3612161.991,4988389.927,1087.707,FOL HOI LOCATE MARK 16.0' DEEP 312,3612171.248,4988379.108,1086.091,WATER EDGE 313,3612172.177,4988405.790,1085.733,WATER EDGE 314,3612096.277,4988374.829,1093.943,EOG 315,3612153.575,4988375.004,1095.612,EOG 316,3612207.449,4988374.118,1095.512,EOG 317,3612334.540,4988374.525,1092.954,EOG 318,3612319.307,4988375.112,1093.079,FOL HOI LOCATE MARK 319,3612307.170,4988375.478,1093.178,FOL HOI LOCATE MARK 320,3612299.851,4988376.698,1093.309,FOL HOI LOCATE MARK 321,3612291.977,4988378.280,1091.902,FOL HOI LOCATE MARK 8.0' DEEP 322,3612284.481,4988379.234,1091.620,FOL HOI LOCATE MARK 323,3612276.787,4988382.356,1089.472,FOL HOI LOCATE MARK 324,3612269.330,4988385.396,1088.590,FOL HOI LOCATE MARK 325,3612264.282,4988386.511,1088.620,FOL HOI LOCATE MARK LOCATE MARK 6.5' DEEP 326,3612258.175,4988388.234,1088.617,FOL HOI LOCATE MARK 327,3612252.350,4988390.575,1088.489,FOL HOI LOCATE MARK 8.0' DEEP 328,3612233.838,4988393.431,1088.660,FOL HOI LOCATE MARK 11' DEEP 329,3612241.146,4988392.276,1088.854,FOL HOI LOCATE MARK 330,3612227.280,4988393.294,1088.677,FOL HOI LOCATE MARK 331,3612221.796,4988393.912,1088.759,FOL HOI LOCATE MARK 332,3612213.125,4988394.873,1089.186,FOL HOI LOCATE MARK 16.0' DEEP 333,3612206.625,4988394.786,1089.058,FOL HOI LOCATE MARK 334,3612193.983,4988393.832,1087.690,FOL HOI LOCATE MARK 16.0'DEEP 335,3612188.893,4988388.471,1085.606,WATER EDGE 336,3612192.650,4988396.451,1085.856,WATER EDGE 337,3612182.418,4988362.389,1095.627,CL ROAD - CL BRIDGE 340,3612181.282,4988376.024,1095.598,TOP CONC BRIDGE DECK 0.4' W OF E EDGE (12.42' TO FL) 8043,3618478.920,4993657.660,1142.710,ALUMDISK USGS 8043\_GNSS, 3618478.920, 4993657.660, 1142.710, Autonomous Setup







HARDIN COUNTY

## HARDIN COUNTY DRAINAGE DISTRICT UTILITY PERMIT APPLICATION

Applicant:	Company Name
	210 5 3rd 5t Address
	Ames Jour Joolo City State Zip
Applicant Contact:	Sean Hostetler (515) 322=0135 Name Phone
	Email
Utility Type:	Communications
Drainage District(s) Cros	ssed:
Facilities Crossed (spec	ific tile, open ditch): Lat 1, Lat 2, Main + Open ditch
Description of Work:	Placing fiber optic cable in Row of 170th st
(Location plan of	from Oyour to NAVE in the north Row
proposed utility must be attached.)	170th ST

Pursuant to Code of Iowa Section 468.186, approval is hereby requested for the right, privilege and authority to construct, operate and maintain utilities on, over, across or beneath established Hardin County Drainage Districts, subject to the attached Requirements for Construction On, Over, Across or Beneath Established Drainage District. Failure to comply with said requirements shall be ground for revocation of the permit by the Hardin County Board of Supervisors.

10/18/18 Date

Applicant Signature

Submit Form and Location Plan To:

Hardin County Auditor's Office Attn: Drainage Clerk 1215 Edginaton Ave, Suite 1 Eldora, IA 50627 Fax (641) 939-8225 drainage@hardincountyia.gov

		For Office Use Only
Application Approval:		
By: Board of Supervisor Chairman, Acting as Drainage District Trustee	Date:	
APPROVED PERMIT #:		



#### REQUIREMENTS FOR CONSTRUCTION ON, OVER, ACROSS OR BENEATH ESTABLISHED DRAINAGE DISTRICT

Upon issuance of a permit for utilities on, over, across or beneath established Hardin County Drainage Districts, the applicant shall be governed by these requirements and shall comply with all conditions contained herein.

- 1. The Applicant shall furnish the Drainage District, or its representative, plats showing the exact location of the proposed construction. If it is found that such locations are in conflict with the present or proposed facilities and that a more desirable location is possible, the Applicant shall review such possible alignment changes. No construction is to commence with the drainage facility without an approved application.
- 2. Applicant shall comply with Iowa One-Call requirements prior to commencing any work.
- 3. The Drainage District shall provide Applicant access to maps or other information regarding the location of all known drainage district facilities so that reasonable care may be taken by Applicant to avoid un-necessary damage to said drainage district facilities.
- 4. The Applicant shall hold the Drainage District harmless from any damage that may result to the Drainage District facility because of the construction or maintenance of the utility, and shall reimburse the Drainage District for any expenditures that the Drainage District may have to make on said Drainage District facilities resulting from Applicant's construction and installation of utilities, or their subsequent repair or modification.
- 5. The Applicant shall take all reasonable precaution during the construction of said utility to protect and safeguard the lives and property of the public and adjacent property owners and shall hold the Drainage District harmless from any damages or losses that may be sustained by adjacent property owners on account of such construction operations. Further, Applicant agrees to replace, repair or reimburse all damages to private property occasioned by Applicant's installation of subsequent modification or repairs.
- 6. The Drainage District assumes no responsibility for damages to the Applicants property occasioned by any construction or maintenance operation of said Drainage District facilities, subsequent to Applicants installation.
- 7. A copy of a certificate of insurance naming the County/Drainage District as additional insured for their permit work shall be provided to the County Auditor prior to installation. The limit of liability under the insurance policy shall not be less than \$1,000,000 per occurrence.
- 8. The Applicant agrees to give the Drainage District twenty-four (24) hours (Saturday and Sunday excluded) notice of its intention to commence construction on any lands within the jurisdiction of the Drainage District. Said notice shall be made in writing to the County Auditor or to the designated Drainage District representative.
- The Applicant agrees to place permanent, visible markers or monuments at locations where utility crosses Drainage District facilities. These monuments or markers shall identify the owners name, address and phone number.
- 10. The Drainage District Trustees may appoint a representative to inspect and approve all construction across Drainage District facilities as part of this permit. All compensation, wages, mileage and other expenses for this representative will be paid by the Applicant. It will be the responsibility of the Applicant to make all contacts with private parties (adjacent owners/operators) to determine the location of private drainage facilities. Said representative will also inspect all crossing of Drainage District facilities and may, if required, observe the crossing of private drainage facilities, and shall have the authority to require the Applicant to excavate and expose the crossing of any Drainage District facility where the representative believes it prudent to visually examine Applicants crossing of the Drainage District facility. Further, said representative has the authority to suspend construction and installation by the Applicant within any Drainage District jurisdiction by verbal order to the contractor at the site and a telephone call to Applicants contact person listed on page 1 within six (6) hours of the verbal order.



11. The construction and maintenance of Applicants installation shall be carried on in such a manner as to not interfere with or interrupt the function of said Drainage District facilities without the express written consent of the Drainage District Representative. In the event it becomes necessary to temporarily stop the flow of water, the following shall be completed by the Applicant:

HARDIN COUNTY

- a. If the crossing involves a tile line, the replacement of tile with approved materials, in the manner approved by the Drainage Districts designated representative, shall be performed as rapidly as possible. If the approved method of repair is impossible and the volume of water flowing in the tile is sufficient to create the possibility of crop loss or property damage, the Contractor will be permitted to temporarily block the tile line to prevent the flow of this tile water into the pipeline, or tile line ditch. In the event this tile line is so temporarily blocked, the Contractor will be expected to provide sufficient pumping equipment to pump the impounded tile water across the construction ditch to the undisturbed tile line. Such temporary blockages of said Drainage District tile lines will be removed a rapidly as possible and any tile repairs caused by this blockage will be immediately repaired at the Applicants expense.
- b. If the crossing involves an open ditch that is carrying sufficient flow of water to make it necessary to place a temporary dam across said open ditch, such temporary dams may be constructed only upon approval from the Drainage District designated representative. The maximum elevation of this impounded water shall be determined by the designated Drainage District representative and all excess water must be allowed to flow across the construction ditch through either a closed metal culvert pipe or by pumping. All temporary dam structures are to be removed as soon as the crossing is completed. The construction and removal of these dams shall be in such a manner that the smooth and efficient function of the drainage ditch is not impaired, with all costs and damages borne by Applicant.
- 12. The Applicant will at any time subsequent to the commencement of construction, and at Applicants sole expense, reconstruct or replace its installation as may be necessary to conform to new grade or alignments resulting from maintenance or construction operations by the Drainage District in connection with any of its drainage facilities. Applicant agrees to do this within forty-five (45) days of receipt of written request from the Drainage District, or such longer time period as the Drainage District may specify, without cost to the Drainage District. Such reconstruction or realignment of Applicants improvements shall be made in accordance with and approved by the Drainage District or its designated representative. If the Applicant is unable to comply within the time period specified above, the Drainage District may cause the work to be done and the Applicant will pay the cost thereof upon receipt of a statement of such costs.
- 13. CROSSING OF OPEN DITCH FACILITIES. Utility crossings shall be constructed as follows, as directed by the designated representative of the Drainage District:
  - a. Passage of installation in a horizontal plane five feet (5') below design grade of drainage ditch, as established by the Drainage District representative.
  - b. The above depth to extend to a point two (2) times the design base width of ditch either side of centerline of drainage ditch (measured along the centerline of utility) unless the existing base width is greater than the design bases width. If the existing base width is greater than the design with, the depth is to extend to a point two (2) times the existing width.
  - c. The rate of slope for transition from normal utility laying depth of crossings of drainage ditches shall not be steeper than 4:1.
  - d. If such ditch crossings occur at points of outlets of Drainage District or private tile lines or within twenty-five feet (25') of said outlets, such outlets must be relocated to a point not less than twenty-five feet (25') from such crossings. Such relocations shall be at the expense of the Applicant and as directed by the representative of the Drainage District.



14. CROSSING OF DRAINAGE DISTRICT TILE LINES. Utility crossings shall be constructed as follows, as directed by the designated representative of the Drainage District:

HARDIN COUNTY

- a. All proposed installations must be placed under the existing Drainage District tile lines. These requirements may be waived only upon the review by and approval of the designated representative of the Drainage District. Such waiver must be in writing.
- b. A minimum of one foot (1') clearance below existing Drainage District facilities must be maintained.
- c. At all crossings of Drainage District tile lines with the proposed utility, one of the following must be used:
  - i. Replace Drainage District tile with reinforced concrete pipe of same or larger diameter than existing tile. Concrete pipe to be 2,000 D strength (Iowa Department of Transportation approved) with standard tongue and groove joints. Pipe to have a minimum of three (3) bolt-type connectors at each joint.
  - Replace Drainage District tile with cathodic protected corrugated metal pipe. Diameter of corrugated metal pipe to be a minimum of two inches (2") larger than outside diameter of tile line being replaced. (Specifications regarding gage, cathodic protection and other details to be subject to review and approval.)
  - iii. Dual wall plastic with specific approval of Drainage District representative.
  - iv. Bore new utility installation; maintain existing tile in an undisturbed state.
- d. The length of tile to be replaced by any of the above alternates is as follows:
  - i. Eight-inch (8") tile and smaller: Six feet (6') either side of centerline of proposed installation, measured at right angles to the centerline of installation.
  - ii. Ten inch (10") tile and larger: Ten feet (10') either side of centerline of proposed installation, measured at right angles to the centerline of installation.
- e. At all crossings of Drainage District tile lines where the Drainage District and private tile lines are damaged by the construction, maintenance or repair of Applicants installation shall be repaired as directed by the Drainage Districts designated representative.
- 15. This permit is subject to existing regulations and statutes of the State of Iowa and future regulations, which may be promulgated or enacted.
- 16. This application is subject to revocation by Hardin County, if in its judgment it is necessary for legitimate purposes. In such event, written notice shall be provided to permit holder.
- 17. Applicant agrees to pay all other legitimate costs, fees and expenses associated with its crossing of the Drainage District facility, including but not limited to, publication costs, engineering costs and legal service costs. Said costs will be paid within thirty (30) days of the mailing of the statements to the Applicant.
- 18. Applicant agrees to provide a copy of as-built plan of the utility route and location, showing route changes that may have taken place during construction.
- 19. Applicant agrees to include a copy of these requirements to all bidding specifications; or if the construction and installation contract has been let by the time this permit is approved, Applicant agrees to provide a copy of these requirements to the contractor and to advise them that they are bound by the terms of these requirements.



# HARDIN COUNTY

## HARDIN COUNTY DRAINAGE DISTRICT UTILITY PERMIT APPLICATION

Applicant:	South Front Networks Company Name
	<u>320 E Liberty St</u> Address
	Mankato MN 5600   City State Zip
Applicant Contact:	Jay Hanke (612) 204 - 0000 Name Phone
	Email jayhanke@ southfront, io
Utility Type:	Fiber Optic
Drainage District(s) Cro	ssed: J.DD F-H1 DD 120 Ext5 DD98+ DD99
Facilities Crossed (spec	ific tile, open ditch):
Description of Work:	poring a fiber optic cable 3'-5' off back of
(Location plan of proposed utility must	ROW glong Huy 65 south side. Bore all tiles
be attached.)	5' below tile lines. Encase bores with 1.25"
	inner duct.

Pursuant to Code of Iowa Section 468.186, approval is hereby requested for the right, privilege and authority to construct, operate and maintain utilities on, over, across or beneath established Hardin County Drainage Districts, subject to the attached Requirements for Construction On, Over, Across or Beneath Established Drainage District. Failure to comply with said requirements shall be ground for revocation of the permit by the Hardin County Board of Supervisors.

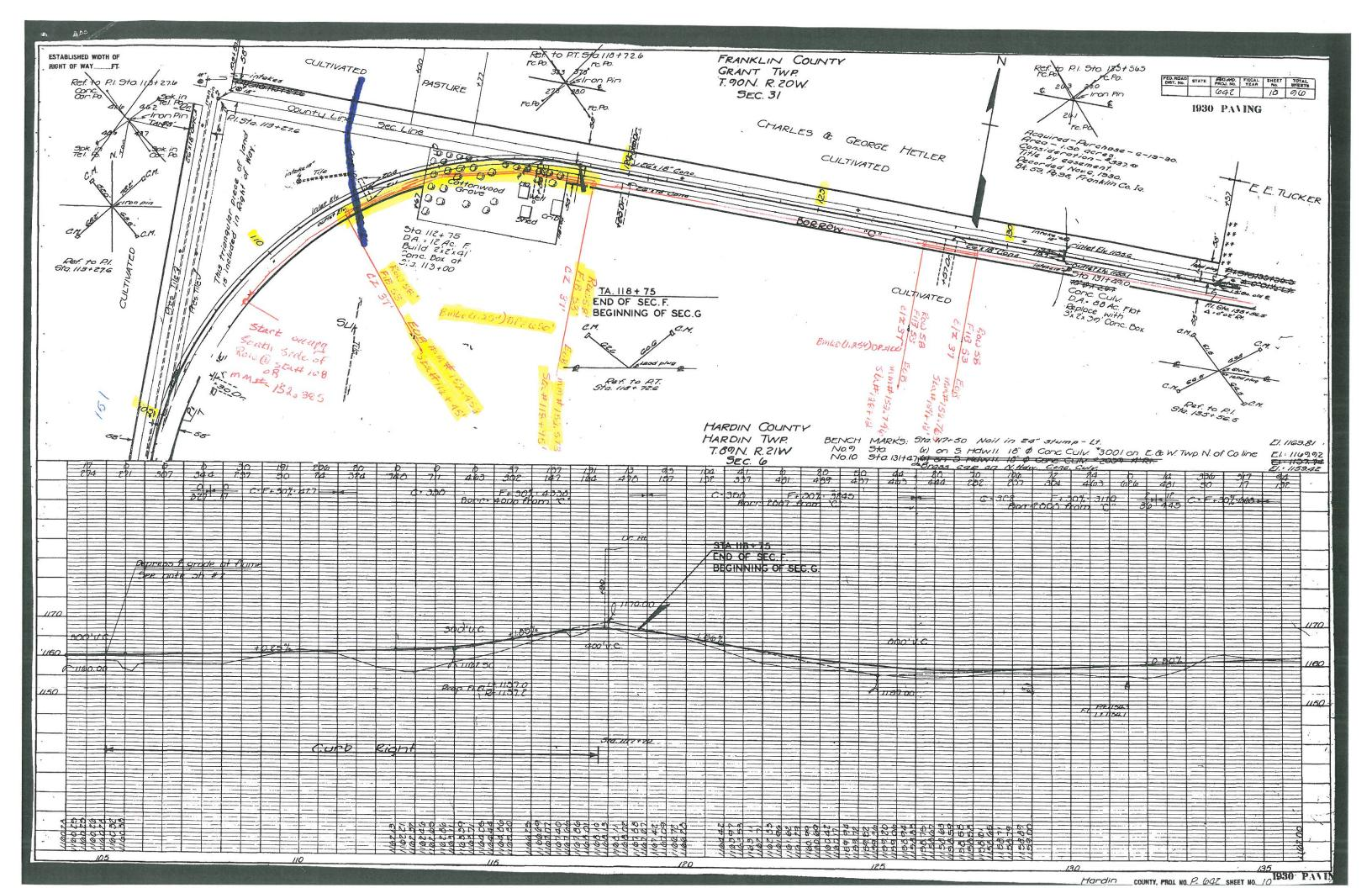
Applicant Signature	Date	
Submit Form and Location Plan To:	Hardin County Auditor's Office Attn: Drainage Clerk 1215 Edgington Ave, Suite 1 Eldora, IA 50627 Fax (641) 939-8225 drainage@hardincountyia.gov	
		For Office Use Only
Application Approval:		
By:Board of Supervisor Chairman, Acting as Dr	ainage District Trustee	
APPROVED	) PERMIT #:	

# Beacon<sup>™</sup> Hardin County, IA



### Overview -----P "Lagr Legend Corporate Limits Political Township Roads — County Road — Federal Highway - Local Road — State Highway - Town Road Parcels — Drainage Tiles **Drainage Districts** <all other values> 📕 Big Four D.D. No. 1 📕 D.D. No. 10 D.D. No. 100 D.D. No. 101 D.D. No. 102 D.D. No. 103 D.D. No. 106 D.D. No. 108 D.D. No. 109 D.D. No. 11 D.D. No. 110 📕 D.D. No. 111 D.D. No. 113 D.D. No. 114 Ex. of D.D. No. 116 📒 D.D. No. 118-232 D.D. No. 119 D.D. No. 12 D.D. No. 120 D.D. No. 121 D.D. No. 122 D.D. No. 123 D.D. No. 124 D.D. No. 125

💴 D D No 127

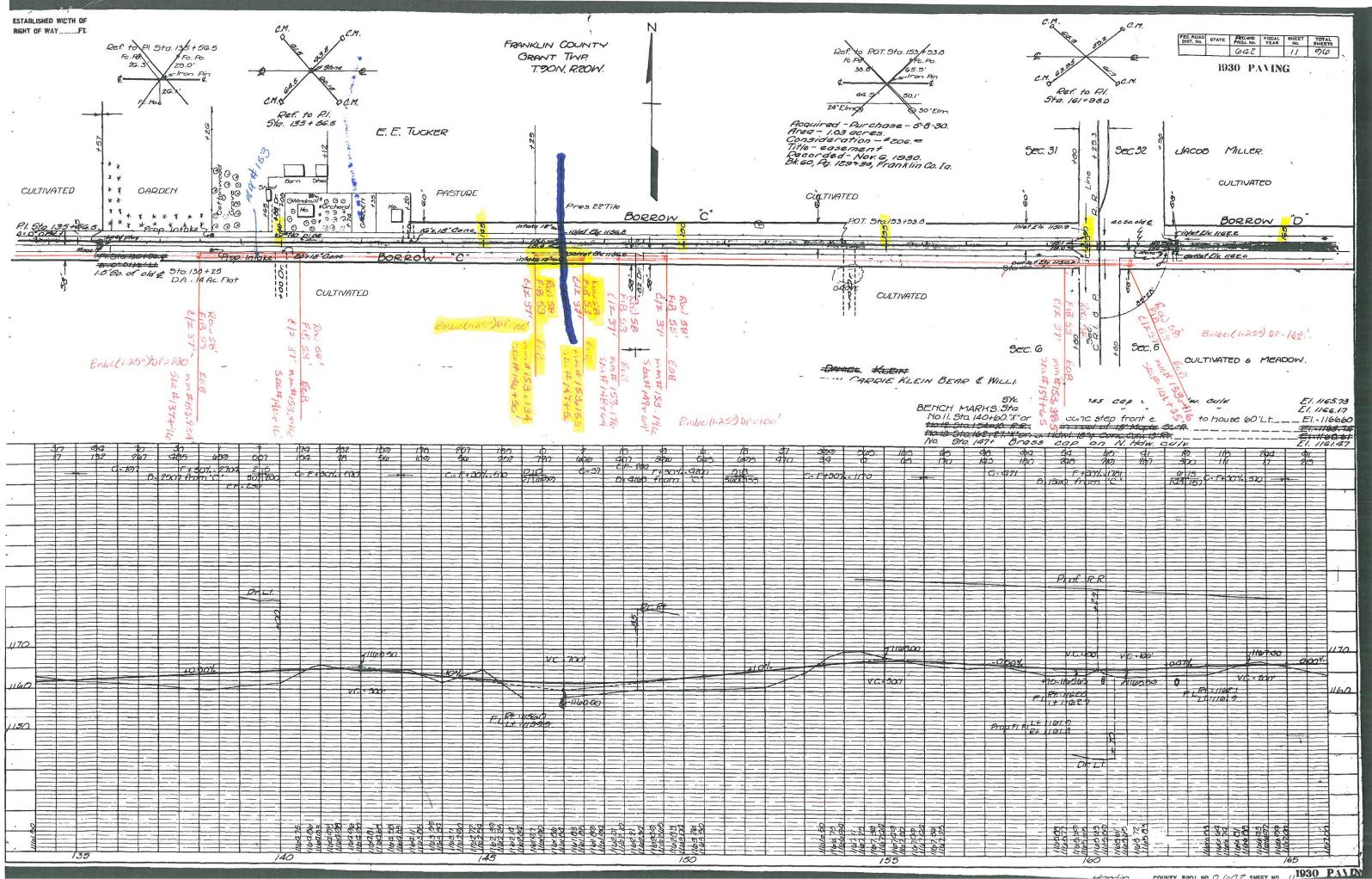


# Beacon<sup>™</sup> Hardin County, IA



### Overview 1 Legend Corporate Limits Political Township Roads - County Road — Federal Highway — Local Road — State Highway - Town Road Parcels — Drainage Tiles **Drainage Districts** <all other values> Big Four 📕 D.D. No. 1 D.D. No. 10 D.D. No. 100 D.D. No. 101 D.D. No. 102 D.D. No. 103 D.D. No. 106 D.D. No. 108 D.D. No. 109 D.D. No. 11 📕 D.D. No. 110 D.D. No. 111 D.D. No. 113 📕 D.D. No. 114 Ex. of D.D. No. 116 D.D. No. 118-232 D.D. No. 119 D.D. No. 12 D.D. No. 120 D.D. No. 121 D.D. No. 122 📕 D.D. No. 123 D.D. No. 124

D.D. No. 125



MULTER BONI NO D FOTT SUEET NO

1930 PALEN

# Beacon<sup>™</sup> Hardin County, IA



### Overview 1 Legend Corporate Limits Political Township Roads - County Road — Federal Highway — Local Road — State Highway - Town Road Parcels - Drainage Tiles **Drainage Districts** <all other values> Big Four D.D. No. 1 D.D. No. 10 D.D. No. 100 D.D. No. 101 D.D. No. 102 D.D. No. 103 📃 D.D. No. 106 D.D. No. 108 📕 D.D. No. 109 📕 D.D. No. 11 D.D. No. 110 D.D. No. 111 D.D. No. 113 D.D. No. 114 Ex. of 1 📕 D.D. No. 116 D.D. No. 118-232 D.D. No. 119 D.D. No. 12 D.D. No. 120 D.D. No. 121 D.D. No. 122 D.D. No. 123 D.D. No. 124 D.D. No. 125

🔲 D.D. No. 127

